kinb ELC 1325 LIB





NEARBY RETAILERS



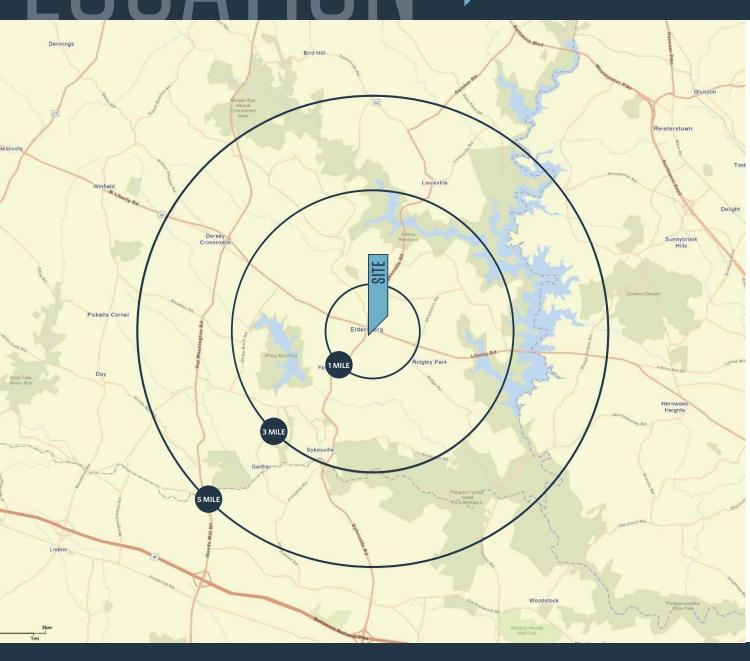
FULLY LEASED

- Close proximity to the signalized intersection of Rte 32 (Sykesville Rd) and Rte 26 (Liberty Rd)
- Excellent visibility and immediate access from Rte. 26 (32,681 vehicles per day)
- National co-tenancy (Qdoba, Verizon Wireless, M&T Bank and Papa John's)
- Located in the amenity-rich heart of Elderburg's trade area
- Nearby retailers include Walmart, Safeway, The Home Depot, T.J. Maxx, Ulta, Kohl's, Martin's Food and more!

MICHAEL GINSBURG mginsburg@klnb.com | 443-632-2041

kinb.com

1325 LIBERTY RD, ELDERSBURG, MD 21784, CARROLL COUNTY



DEMOGRAPHICS | 2022:

| 1-MILE | 3-MILE | 5-MILE |
|-----------------------------|-------------------|-----------|
| Population 7,048 | 32,178 | 44,305 |
| Daytime Popula 5,862 | ation 10,960 | 13,947 |
| Households 2,608 | 11,311 | 15,593 |
| Average HH Inc \$159,641 | come \$162,420 | \$167,314 |

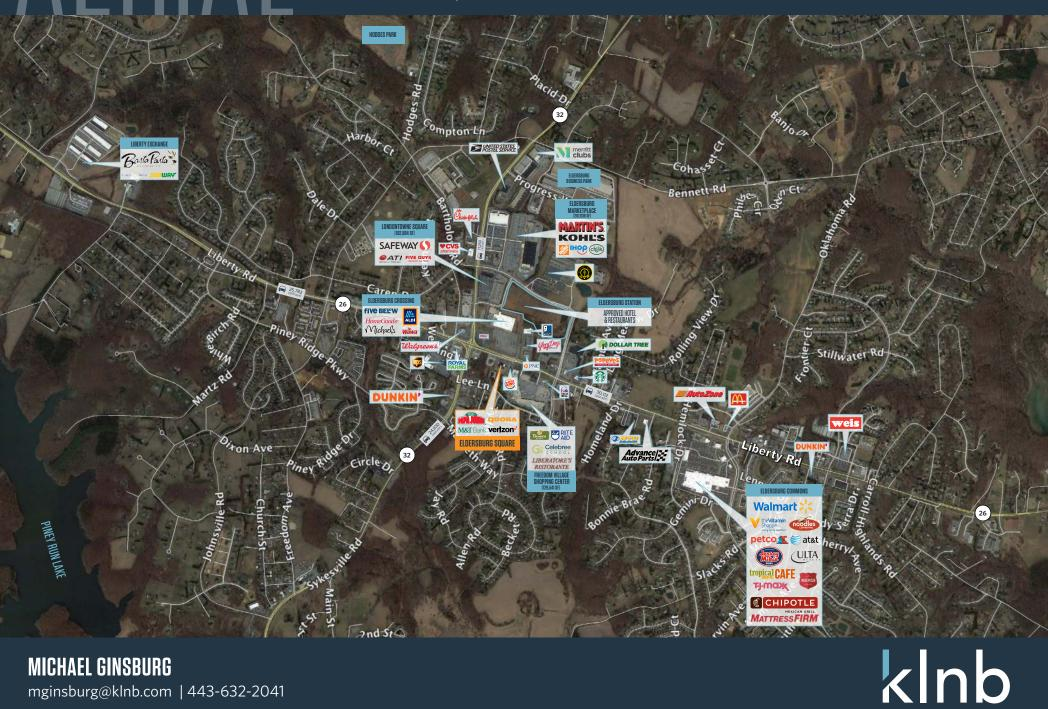
CLICK TO DOWNLOAD DEMOGRAPHIC REPORT

TRAFFIC COUNTS | 2021:

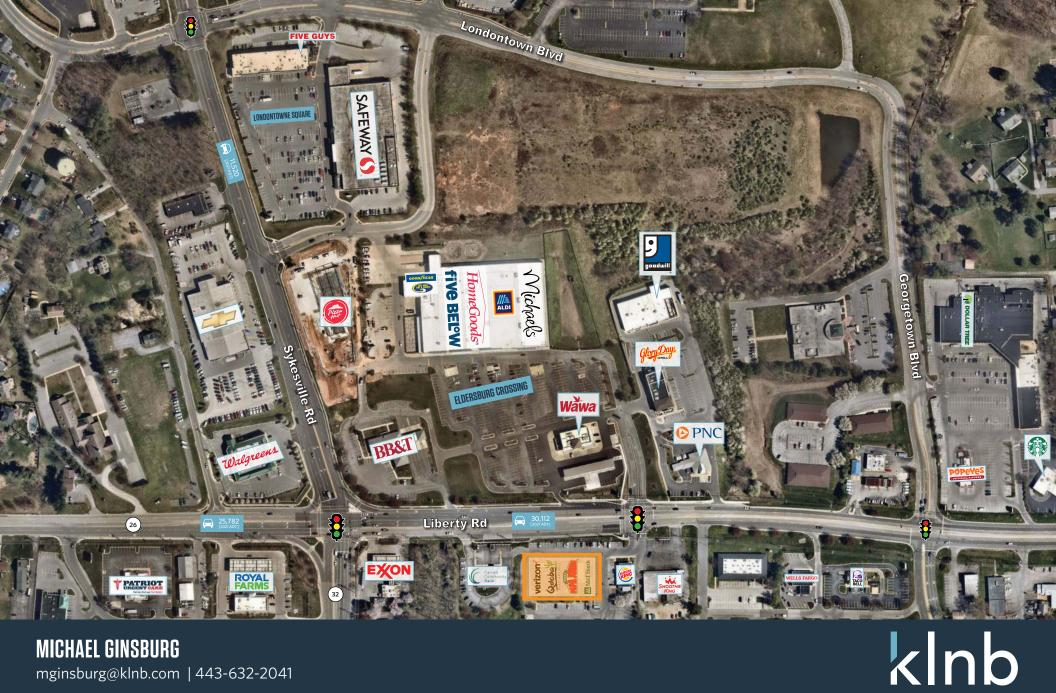
| Liberty Rd [MD-26] | 30,112 ADT |
|-----------------------|------------|
| Sykesville Rd [MD-32] | 24,830 ADT |

kInb

1325 LIBERTY RD, ELDERSBURG, MD 21784, CARROLL COUNTY



1325 LIBERTY RD, ELDERSBURG, MD 21784, CARROLL COUNTY



1325 LIBERTY RD, ELDERSBURG, MD 21784, CARROLL COUNTY



Liberty Rd



kInb

kInb

ELDERSBURG SQUARE

1325 LIBERTY RD, ELDERSBURG, MD 21784, CARROLL COUNTY

FOR MORE INFORMATION, PLEASE CONTACT:

MICHAEL GINSBURG

mginsburg@klnb.com 443-632-2041

100 West Road, Suite 505, Towson, MD 21204



While we have no reason to doubt the accuracy of any of the information supplied, we cannot, and do not, guarantee its accuracy. All information should be independently verified prior to a purchase or lease of the property. We are not responsible for errors, omissions, misuse, or misinterpretation of information contained herein and make no warranty of any kind, express or implied, with respect to the property or any other matters.